

September 2015 MML Conference



Yours Truly

Livable Streets = Complete Streets

A Livable Street...

has been designed and operates with considerations for safe access and movement along and across the street accommodating citizens of all ages and abilities, including motorists, bicyclists, pedestrians, and transit riders.

A Livable Street is not "typical" or "one size fits all"...



Our streets are for *anyone* to use...

- Motorists
- Pedestrians
- Bicyclists
- Transit Riders
- People of all ages, abilities & disabilities

...We should build them that way!



Benefits:

- People who walk or bike
- People who drive or ride transit
- Economically challenged
- People with special needs (ADA)
- Older citizens
- Children/Families
- Business owners/merchants
- Cities/Towns

Everyone!




Other Benefits:

- Connectivity
- Property values
- Economy
- Public Health
- Public Safety
- Environment
- Recreation
- Sustainability
- Community Image
- Quality of Life



Livable Street Elements:

- ➢Sidewalks
- ➤Multi-Use Paths
- ➢ Paved shoulders
- ➢Bike lanes & Wide curb lanes
- Connectivity (Streets, Trails, Sidewalks)
- Mixed Use Development & Varied Architecture/Façade
- Raised Medians & Refuge Areas (e.g. Green Space/Buffer)
- Access Management
- Crosswalks & Pedestrian Signals
- ➢ Roundabouts
- Traffic Calming (Speed Humps, Traffic Circles)
- ➢Intersection Corner "Bump-Outs"







Livable Streets Elements (cont'd):

- Bus Services and Bus stops (Transit)
- ➢Parks
- Street Furniture (Benches, Rest Stops, Etc.)
- ➢Bike Racks
- ➤Street Lighting
- Accessibility Improvements (ADA)
- Safe Routes to School
- ≻"Road Diet"
- ≻Landscaping (e.g. Street Trees)
- ➢ Beautification

(not an all-inclusive list, just some representative elements)







Policy Result:

A planned and built <u>NETWORK</u> of safe and efficient transportation accommodations for pedestrians, cyclists, transit users, and motorists that include people of all abilities...it is NOT every element on every street.



How do we build citizen support?

How are we funding this?


How is this received by the public?

What are some of the obstacles?

What value does it bring to the community?

So how is Lee's Summit implementing Livable Streets?

- Planning (Infrastructure, Land Use and Standards)



So how is Lee's Summit implementing Livable Streets?

- Review and change existing streets and proposed street designs
- Sidewalk and Trail/Path Infrastructure Construction

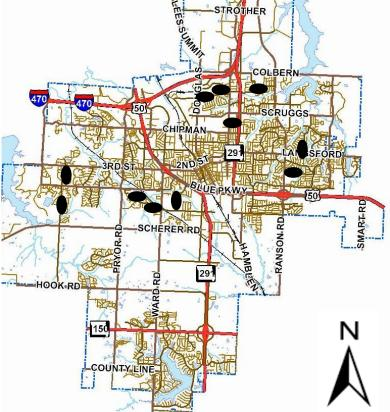


So how is Lee's Summit implementing Livable Streets?



Traffic Calming





LAKEWOC

So how is Lee's Summit implementing Livable Streets?

Roundabouts



So how is Lee's Summit implementing Livable Streets?

Road Diets







So how is Lee's Summit implementing Livable Streets?

Paved Shoulders







Turf Shoulders



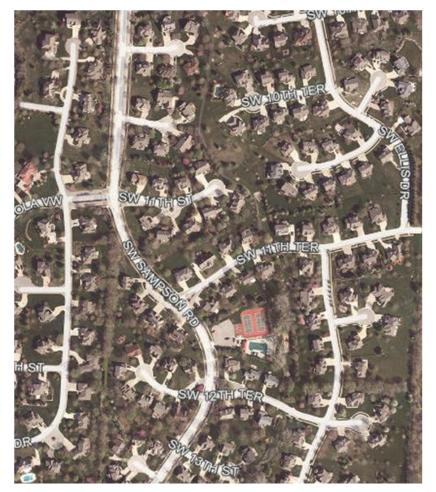


Paved Shoulders



So how is Lee's Summit implementing Livable Streets?

- Building and Promoting the Street Grid/Connectivity (Changing and Promoting Better Development)
- New and Improved Road Connections
- More Connected Subdivisions



LS





LS

So how is Lee's Summit implementing Livable Streets?

- Street Lighting (Neighborhoods and Major Roadways)
- Landscaping (Douglas, Tudor, Ward)
- Safety Studies & Planning Studies (Safe Routes to School, Crash Mitigation Plans, Road Safety Audit Program)
- Enforcement (Police & Laws) & Education Activities
- Performance Monitoring & Measures



A Livable Street Environment:

S

- "Place Making" for livable streets
- Attractive corridors generate activity



"Place Making"



Downtown Lee's Summit



"Place Making"







Lee's Summit



Recognition/Awards

- Nationally Recognized Livable Streets Policy
- BFC Designation (Bronze 2012-2016)
- WFC Designation (Silver 2015-2020)









- Resources
 - Manuals & Guides
 - Conferences & Workshops
 - BFC
 - WFC
 - Professionals
 - Community Advocates/Advisory Boards
 - Partnerships and Collaborators (e.g. Schools)



Online Resources:

Facebook:

Livable Streets Lee's Summit Missouri Livable Streets

Websites:

www.livablestreetsls.comwww.cityofls.nemhttp://livablestreets.missouri.edu/www.bikewalkkowww.completestreets.orgwww.apha.orgwww.mobikefed.orgsmartgrowthamwww.marc.org/bikeped/trailnet.orglivablestreets.missouri.edu/pednet.orgwww.marc.org/transportation/completestreets.htm

Online Reference Materials:

Missouri Livable Streets Design Manual Missouri Livable Streets Advocacy Manual MARC Complete Streets Policy Guidebook Complete Streets Best Practices (B. McCann)

<u>www.cityofls.net</u> <u>www.bikewalkkc.org</u> <u>www.apha.org</u> <u>smartgrowthamerica.org/complete-streets</u> <u>trailnet.org</u> <u>pednet.org</u>

How do we build citizen support?

How are we funding this?

How is this received by the public?

What are some of the obstacles?

What value does it bring to the community?

www.livablestreetsls.com



- > Blogs
- > Contact Us
- > Become a Stakeholder
- > Search

Livable Streets Initiative

Are you a friend of Livable Streets Lee's Summit on Facebook yet? If not, then click here!